

Y PWYLLGOR CYNLLUNIO

03 HYDREF 2017

RHANBARTH Y DWYRAIN PLANNING COMMITTEE

**3 OCTOBER 2017** 

**AREA EAST** 



A Better Place...Environment



# CEISIADAU YR ARGYMHELLIR EU BOD YN CAEL EU CYMERADWYO

# APPLICATIONS RECOMMENDED FOR APPROVAL



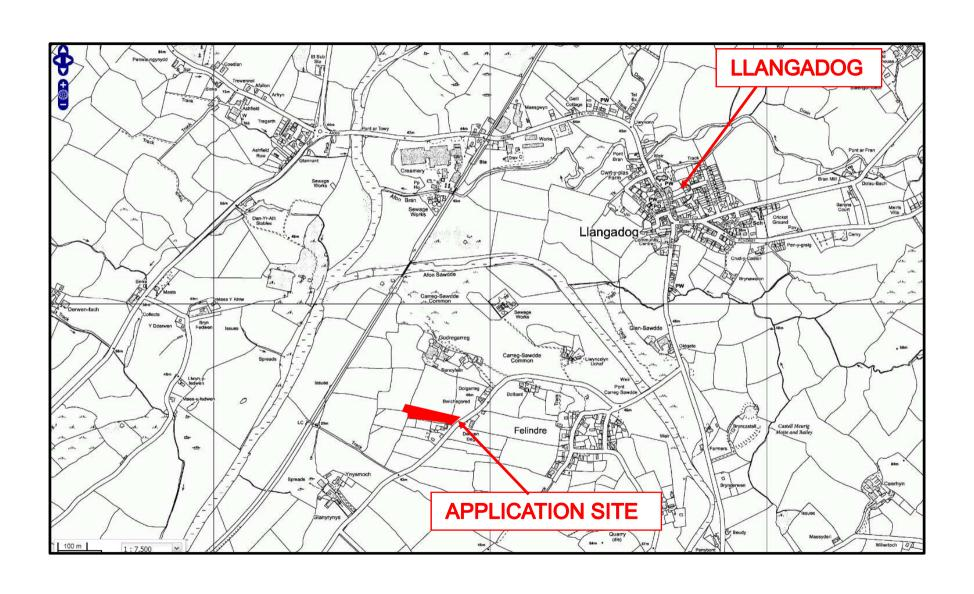
A Better Place...Environment



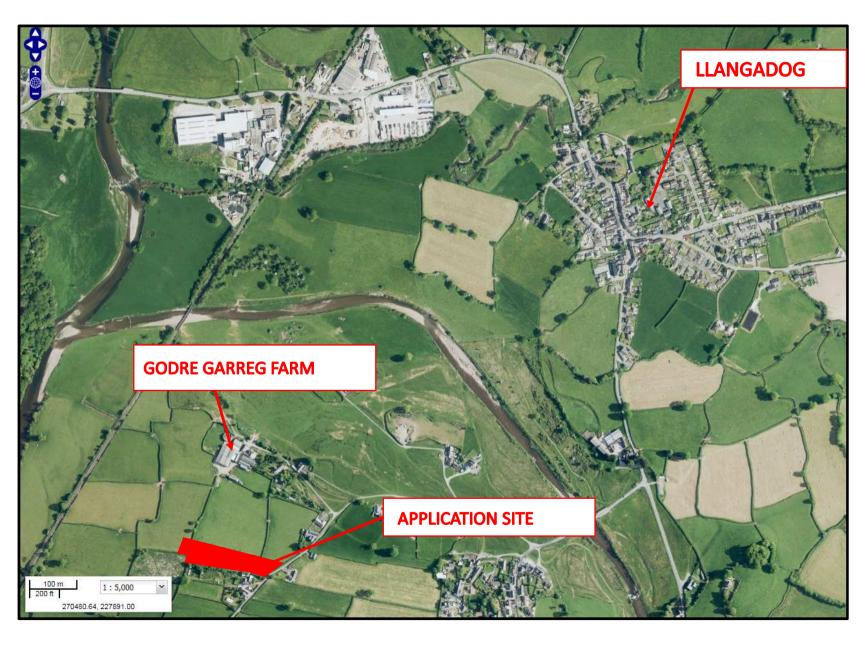


A Better Place...Environment

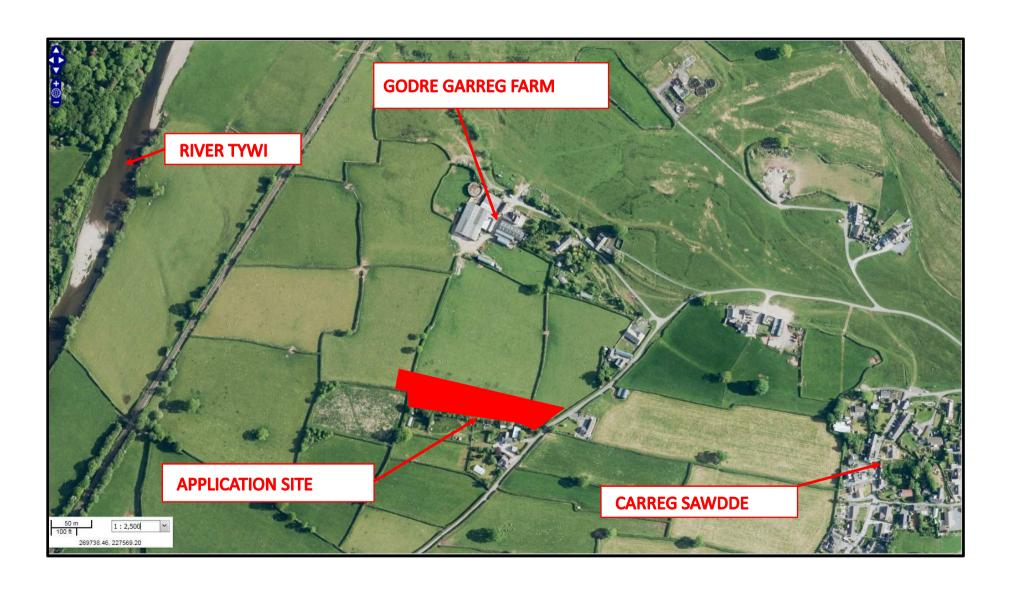
### E/33695 LOCATION PLAN



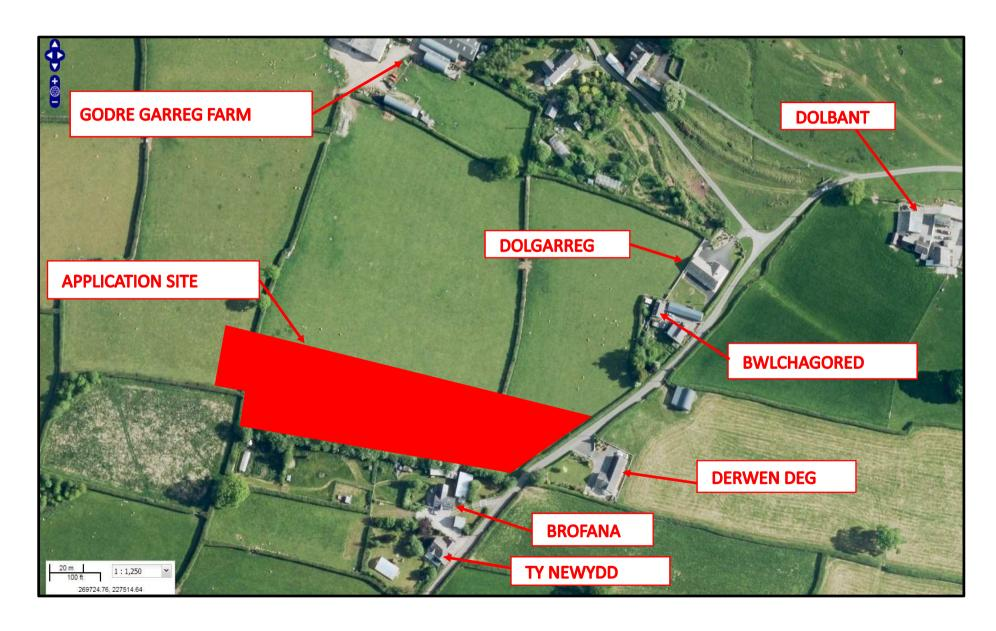
## E/33695 AERIAL SITE PLAN



## E/33695 AERIAL SITE PLAN



## E/33695 AERIAL SITE PLAN



### **SITE PHOTO**



### **SITE PHOTO**



#### SITE PHOTO SHOWING GODRE GARREG FARM



### **SITE PHOTO**



# E/33695 SITE PHOTO SHOWING TY NEWYDD AND BROFANA



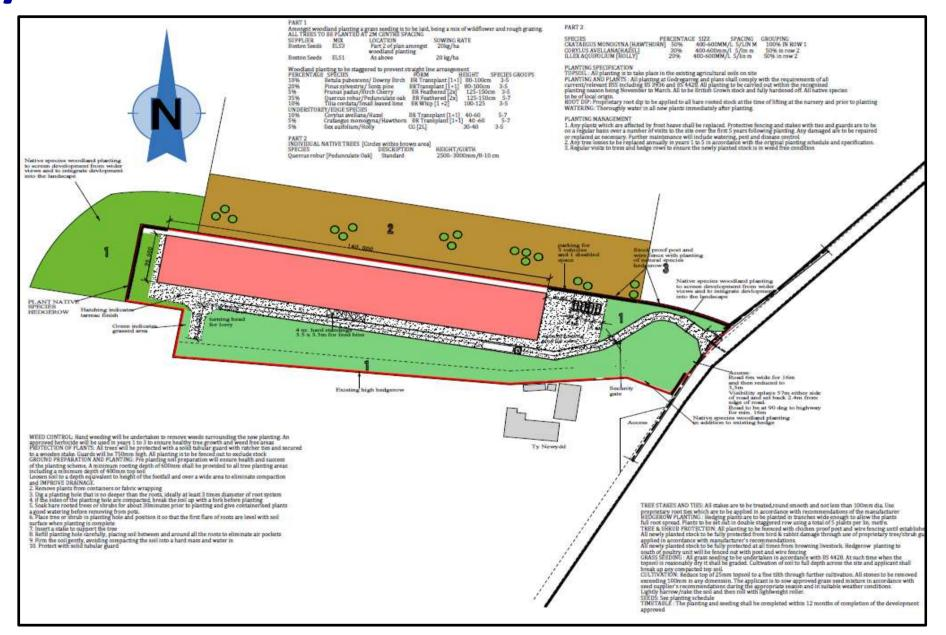
### **SITE PHOTO SHOWING DERWEN DEG**



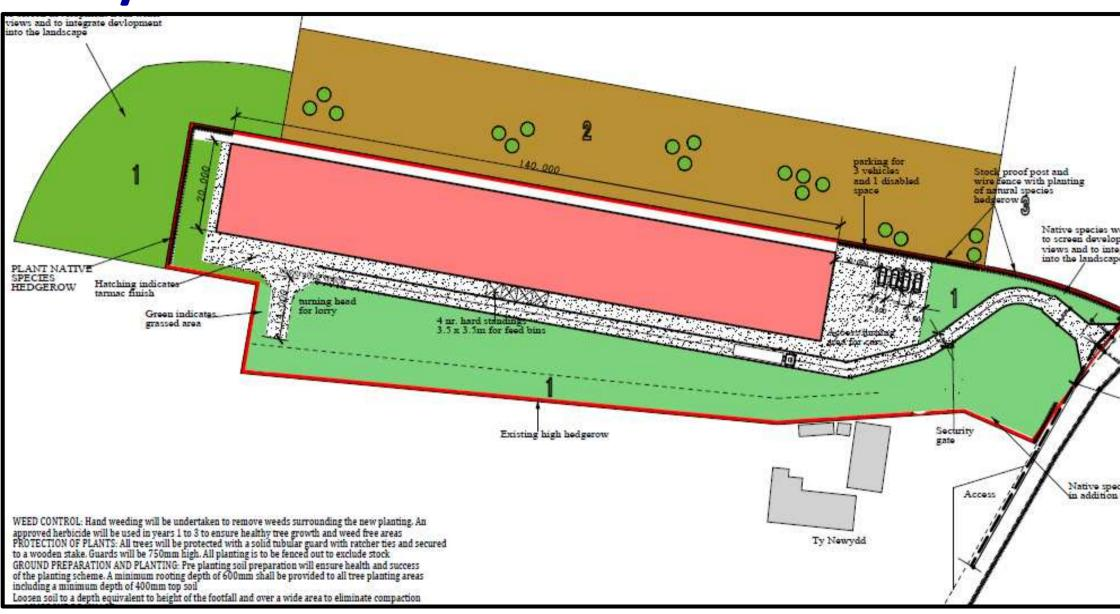
## E/33695 SITE PHOTO SHOWING BWLCHAGORED



#### SITE AND LANDSCAPE PLAN



### E/33695 SITE AND LANDSCAPE PLAN

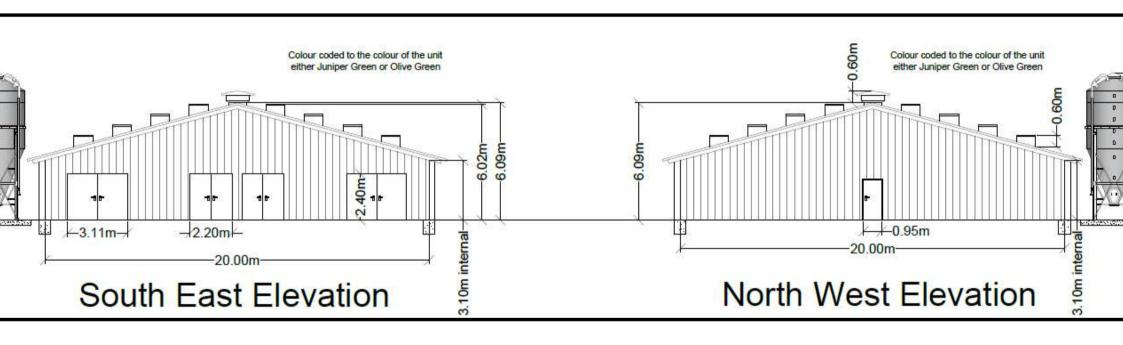


### **ELEVATION PLANS OF BUILDIN**

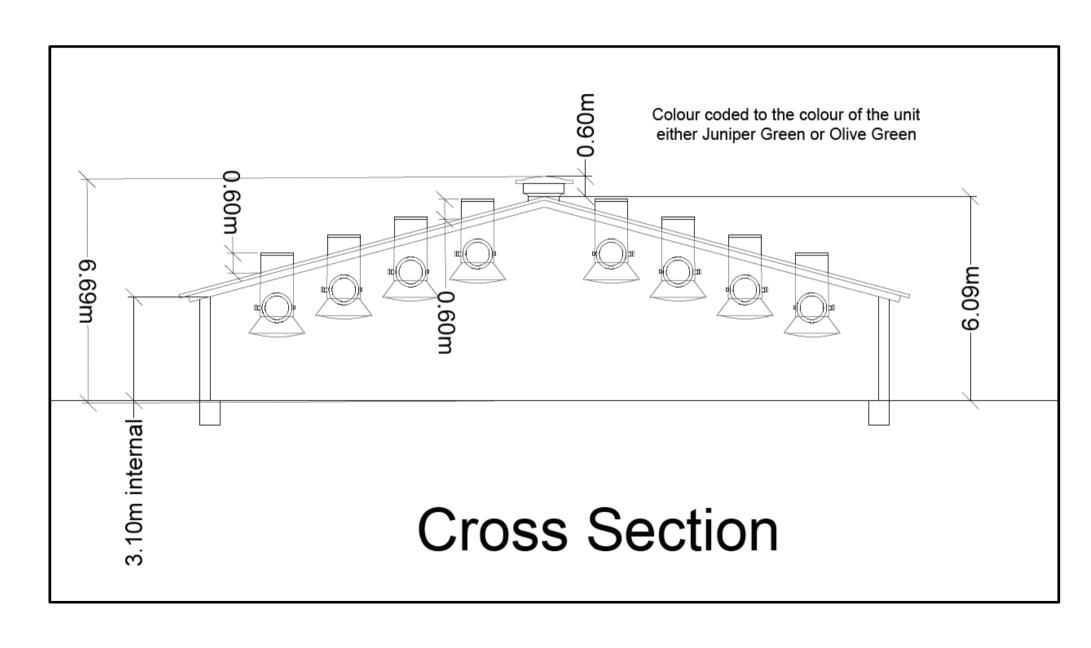




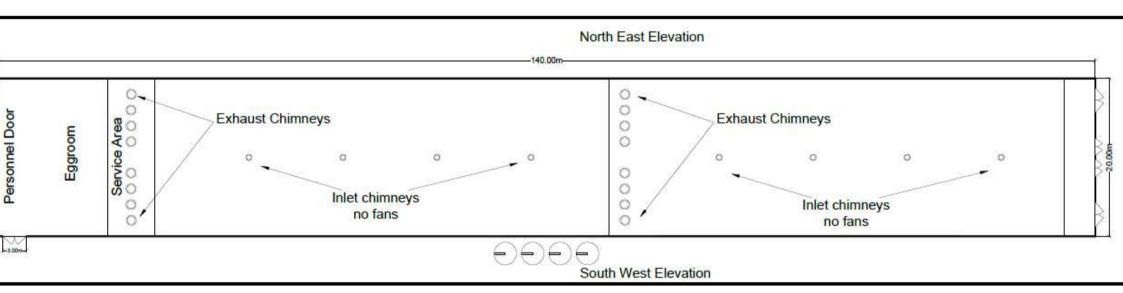
#### **GABLE ELEVATION PLAN OF BUILDIN**



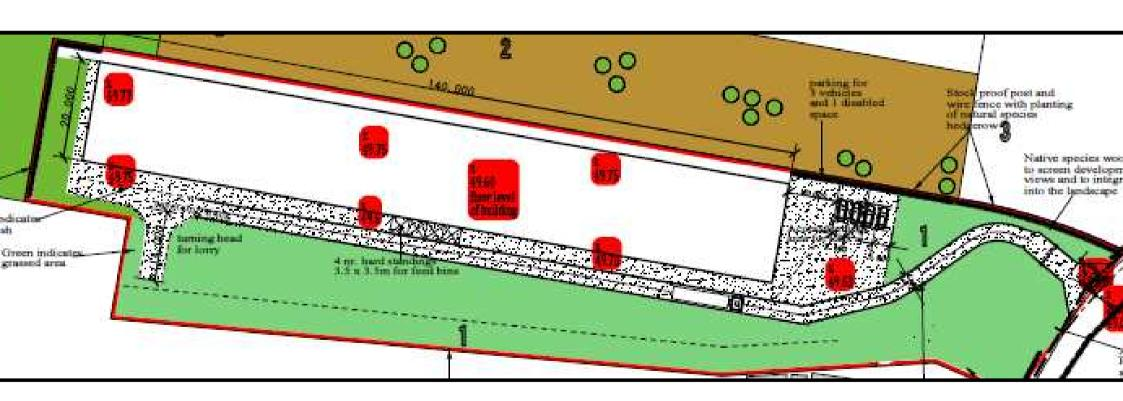
#### **CROSS SECTION PLAN OF BUILDIN**



#### LAYOUT PLAN OF BUILDIN

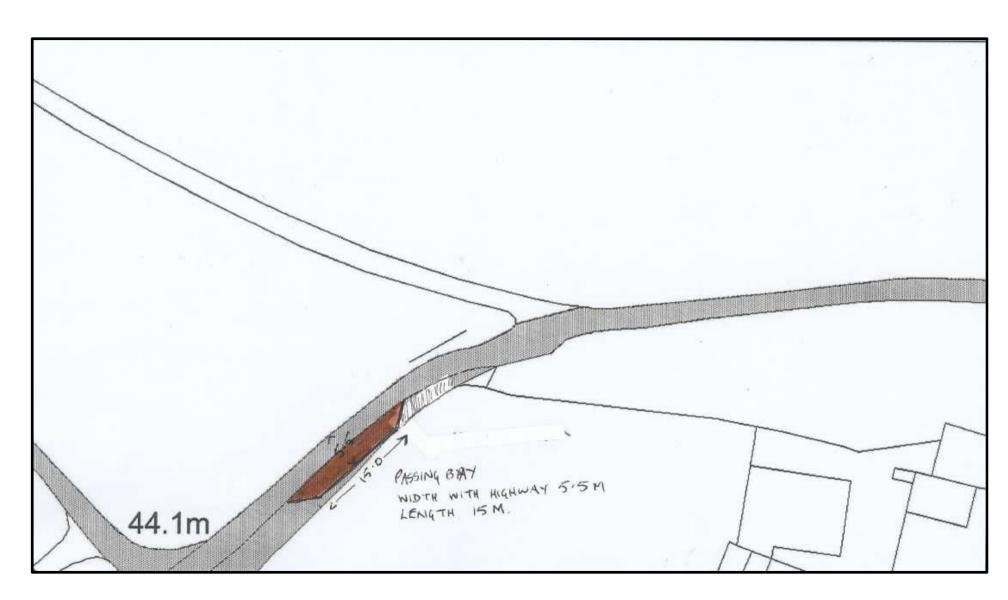


### LAYOUT PLAN OF BUILDING SHOWING LEVE

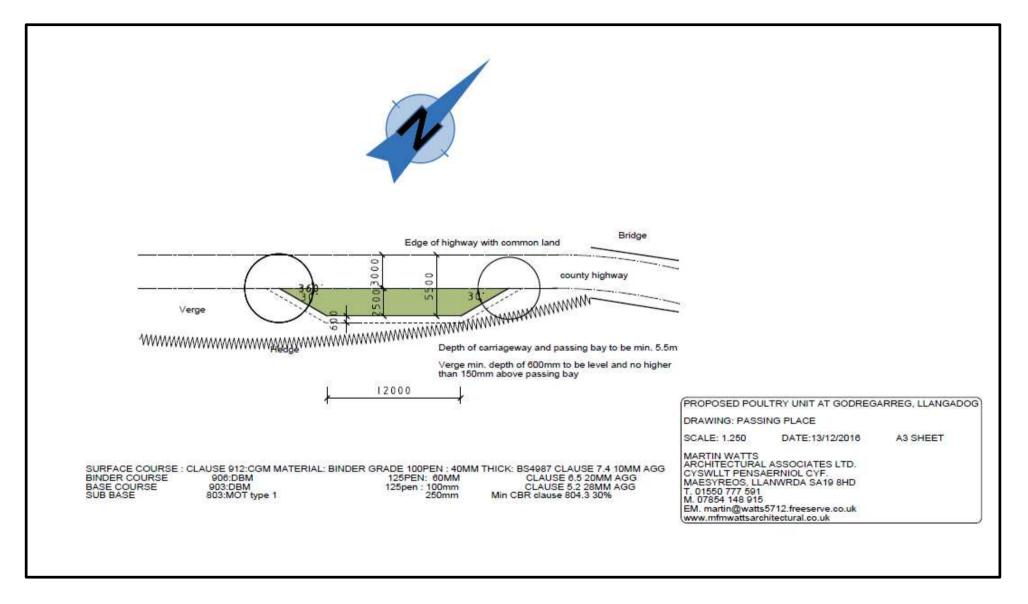


## 33695 LOCATION OF PROPSOED PASSING BAY BETWEEN DOLGARREG AND

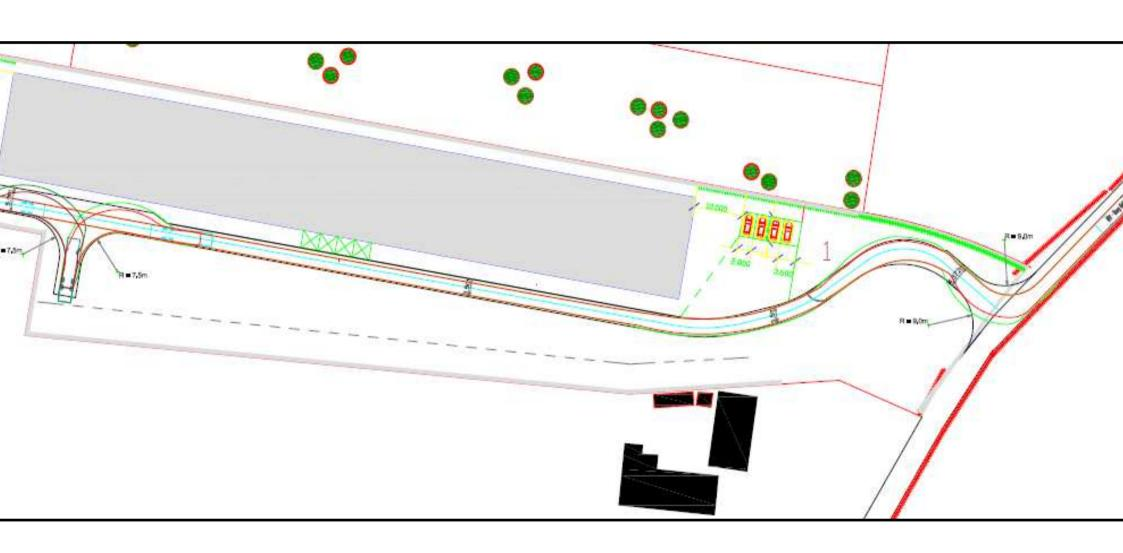
BANT



### E/33695 SPECIFICATION OF PROPSOED PASSING BAY **BETWEEN DOLGARREG AND DOLBANT**



### **HRV TRACKING PLAN**



### **HRV TRACKING PLAN**

